

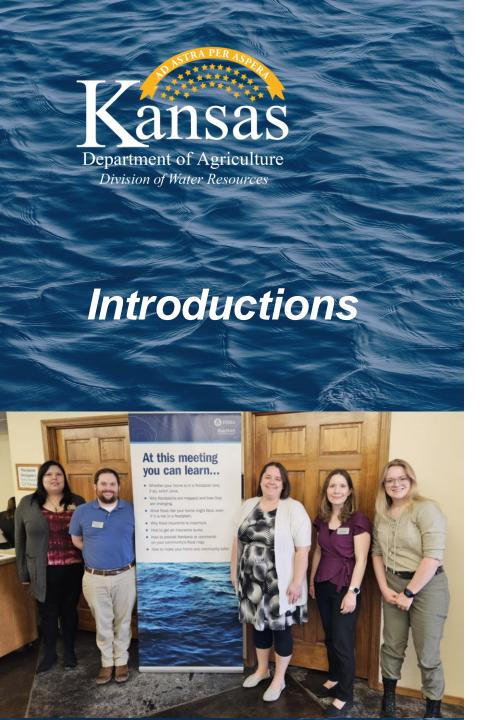






Your engagement in this process is important to the success of this project, so thank you for taking the time to be here today!





Kansas Department of Agriculture

Joanna Rohlf, CFM
Floodplain Mapping
Coordinator

William Pace, CFM
Floodplain Mapping
Specialist

Keegan Schwartz *Floodplain Outreach Specialist*

Benesch

Maria Neeland, PE, CFM Project Manager

Tara Lanzrath, CFM
State NFIP Coordinator

Cheyenne Sun Eagle, CFM
NFIP Specialist

FEMA – Region VII

Dawn Livingston

Regional Project Officer



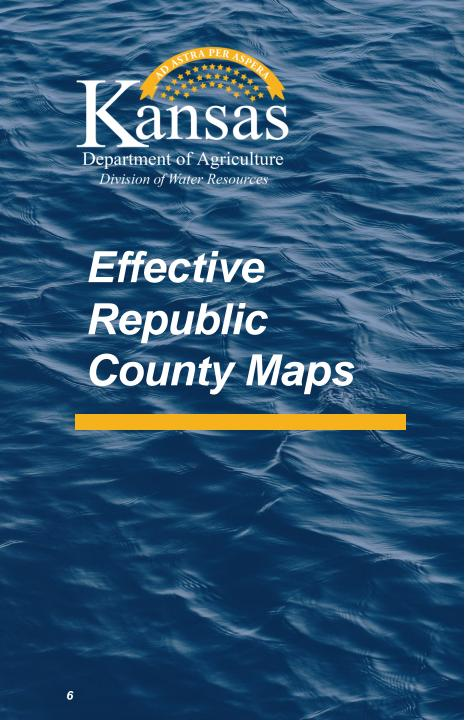
Today's Goals

Share details on the mapping project

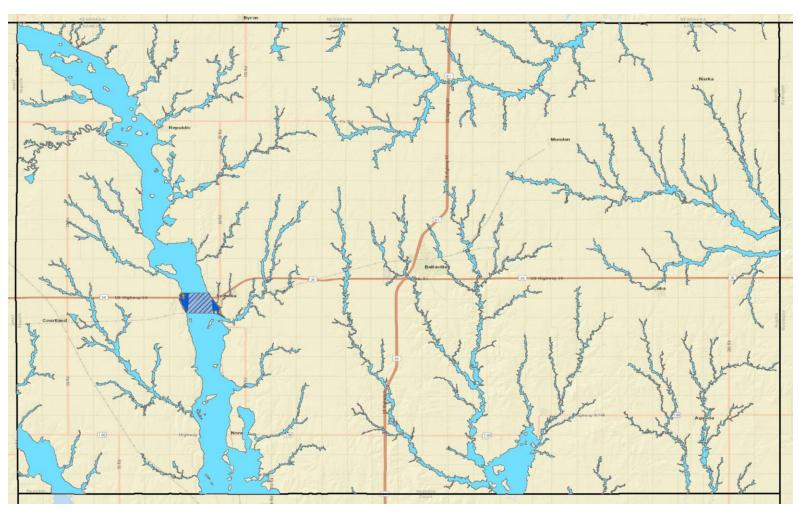
Get initial feedback on modeling methods

Review future steps





Effective December 2010



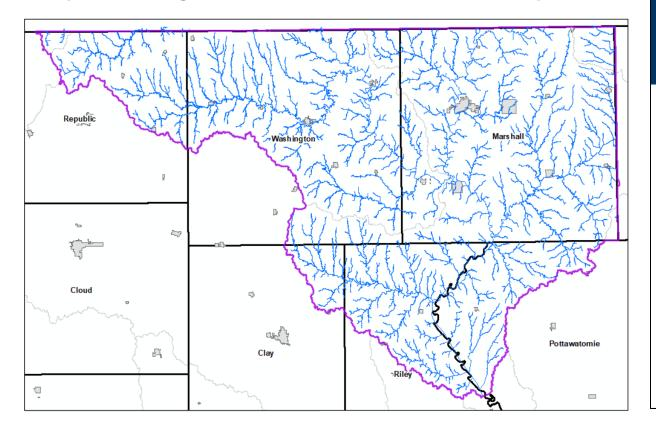
P

AE

AE, Floodway

Background

- Blue Custom Watershed BLE Project
 - Kick-off Meeting: November 2020
 - Discovery Meeting and BLE Review: February 2021



Discovery Report

Blue Watershed HUCS 10270205, 10270206, 10270207

Cities of Axtell, Baileyville, Barnes, Beattie, Blue Rapids, Centralia, Cuba, Frankfort, Green, Greenleaf, Haddam, Hanover, Hollenberg, Home, Leonardville, Mahaska, Manhattan, Marysville, Morrowville, Munden, Narka, Oketo, Olsburg, Randolph, Summerfield, Vermillion, Washington, Waterville, Wheaton

Clay, Marshall, Nemaha, Pottawatomie, Republic, Riley, Washington Counties

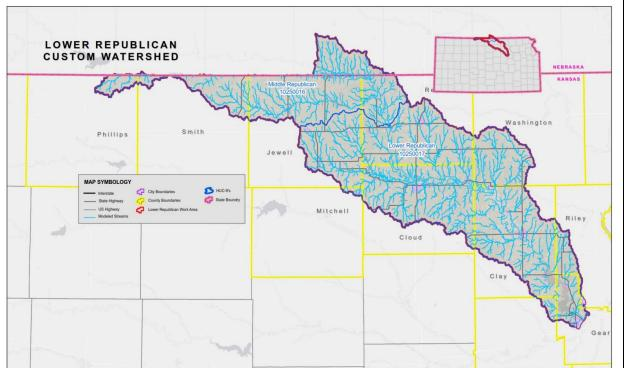
Report Number 01

DRAFT



Background

- Lower Republican Custom Watershed BLE Project
 - Kick-off Meeting: June 2021
 - Discovery Meeting and BLE Review: March 2022





Discovery Report

Lower Republican Custom Watershed HUCs 10250016, 10250017

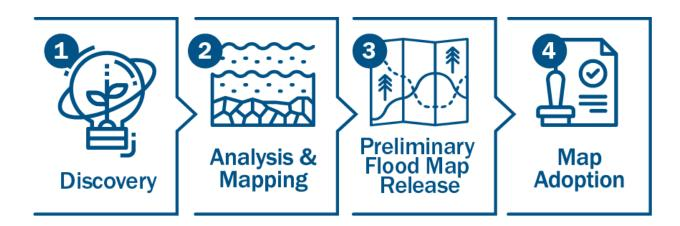
November 2021 MIP Case Number: 20-07-0017S

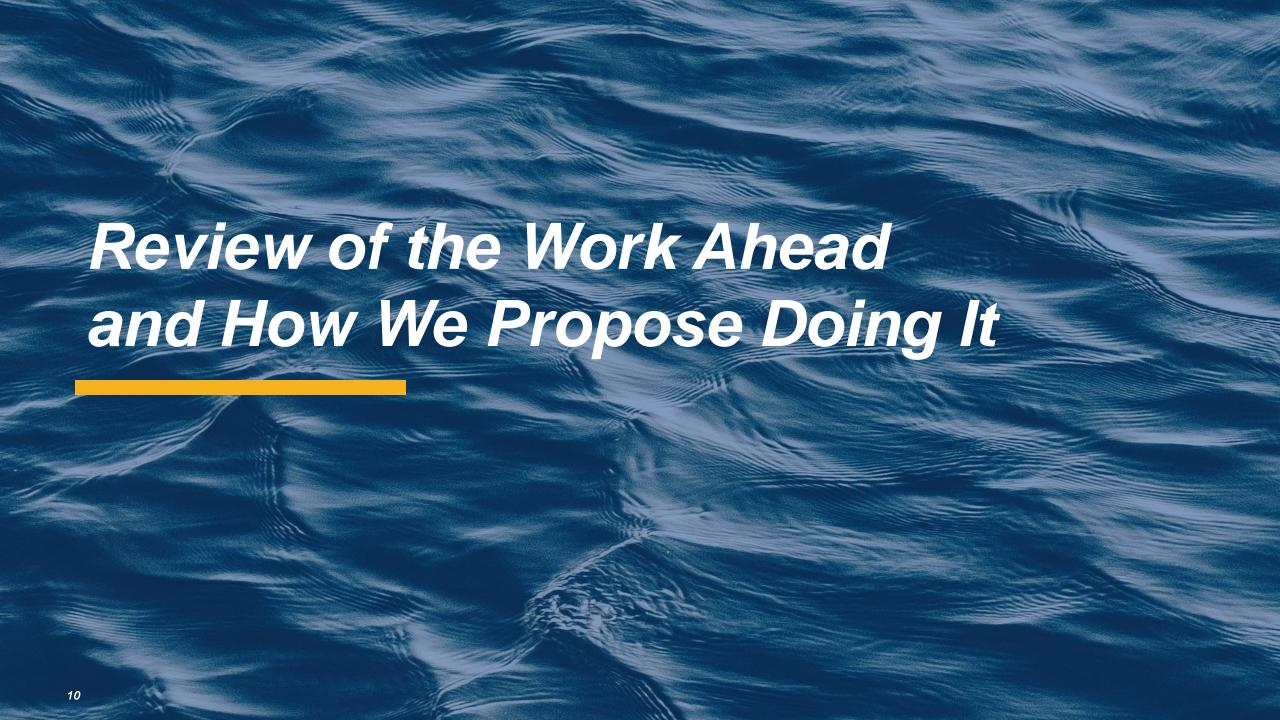




Background

- Through Discovery and conversations with County stakeholders, it was
 determined that updated modeling and mapping for Republic County, using
 newer Lidar and 2D modeling techniques, would be beneficial.
- Therefore, FEMA funded this Data Development Project, which is the next step toward new regulatory maps.
 - Consists of the development of regulatory and non-regulatory products





Definitions



Hydrology *How Much Water?*



Hydraulics
How High Will Water Get?

Republic County 2024 Proposed Mapping Updates

Scoped Studies

New Zone A - Rain on Grid

New Zone A studies will be developed for these streams using 2D "rain on grid" hydrology and 2D HEC-Ras hydraulics.

New Zone A - Gage Analysis

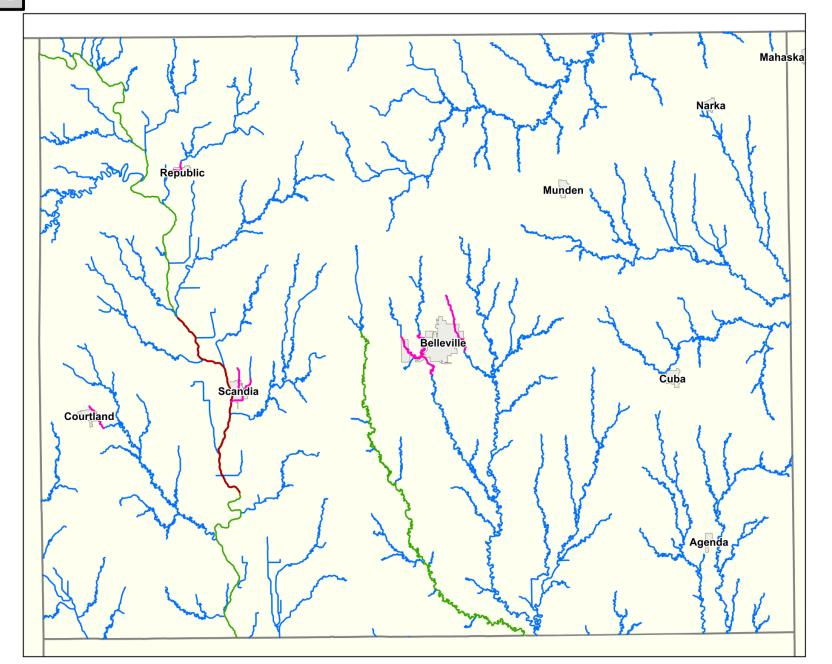
New Zone A studies will be developed for these streams using 2D "rain on grid" hydrology calibrated to gage analysis flows and 2D HEC-Ras hydraulics.


New Enhanced Zone A - Rain on Grid

New Enhanced Zone A studies will be developed for these streams using 2D "rain on grid" hydrology and 2D HEC-Ras hydraulics. Field measured structure data will be incorporated into the modeling.

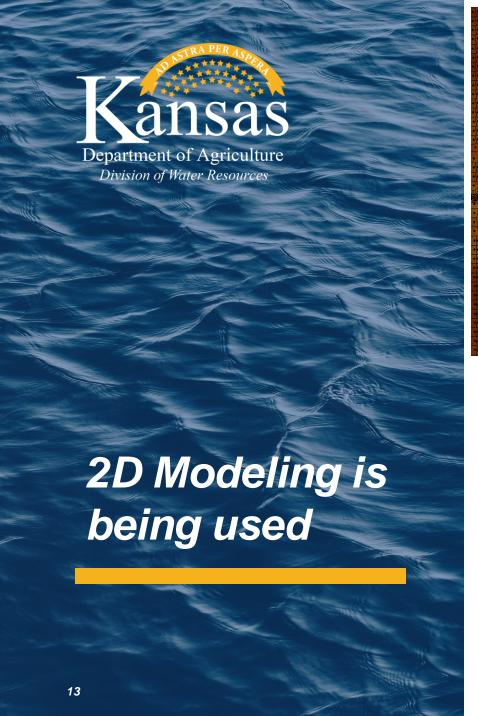
New Zone AE with Floodway - Gage Analysis

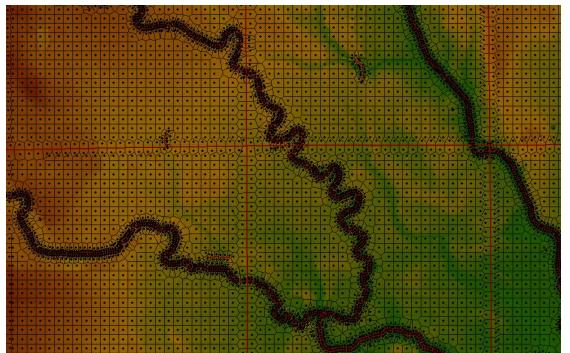
New Zone AE studies will be developed for these streams using 2D "rain on grid" hydrology calibrated to gage analysis flows and 2D HEC-Ras hydraulics. Floodways will be developed. Field measured structure data will be incorporated into the modeling. BFEs will be shown on the maps.



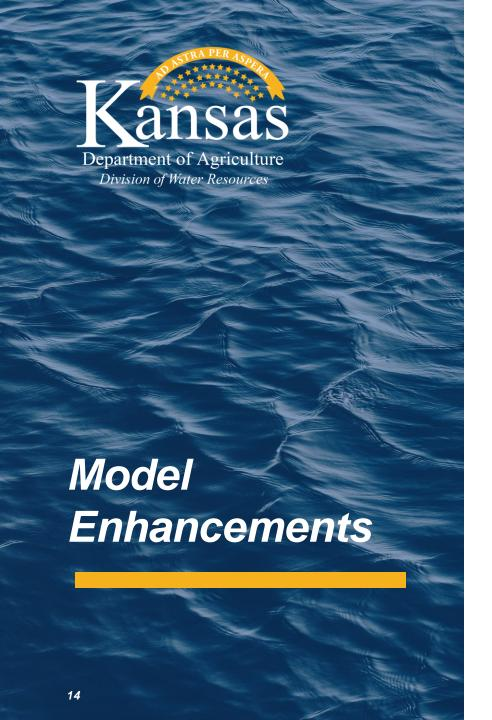




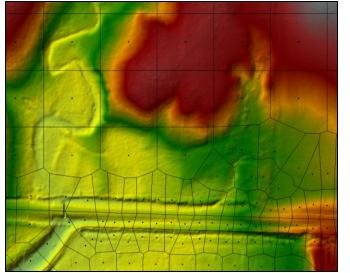









- Enhancements will be made to the BLE modeling that was performed.
 - New Lidar, flown in 2017, will be incorporated.
 - Comments made and additional information gathered during the Discovery phase will be used to enhance the modeling.
 - Additional refinement of the model mesh will be done to improve accuracy of modeling.

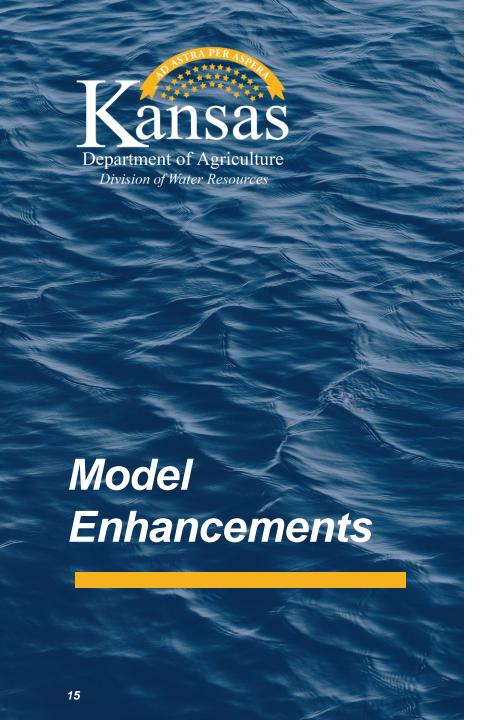




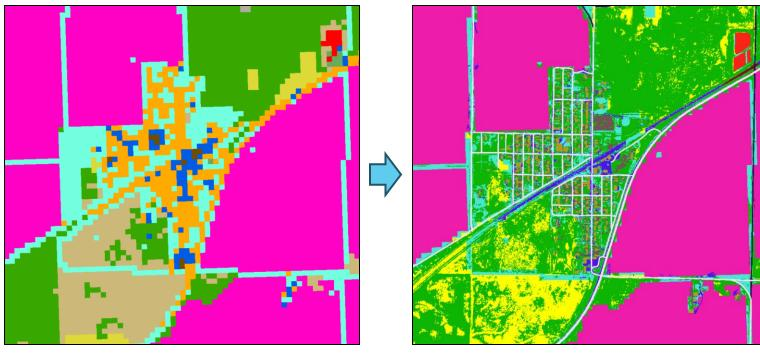


Courser Mesh

Refined Mesh

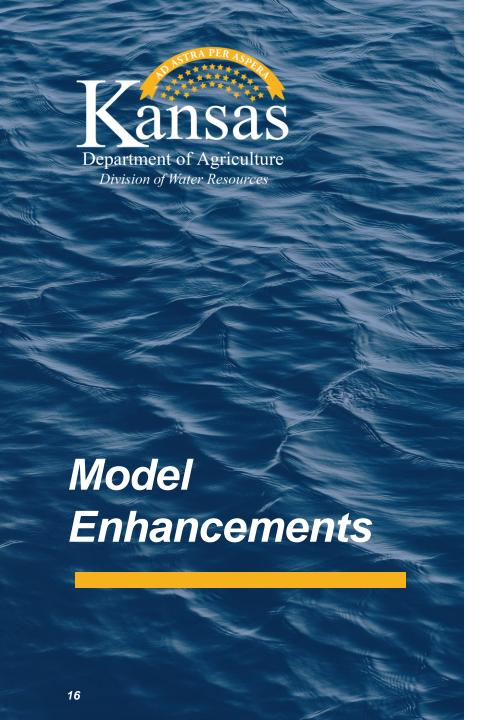


- Enhancements will be made to the BLE modeling that was performed.
 - Landuse refinements will be made.
 - Additional reviews will be performed

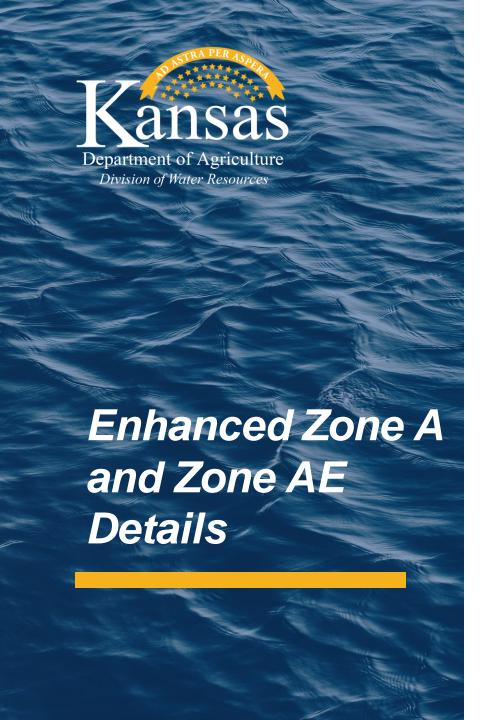


Standard Landuse

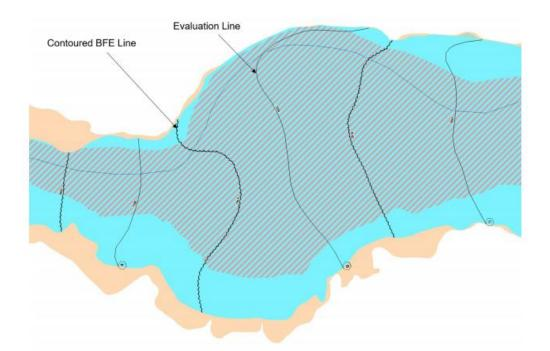
Refined Landuse



- The hydrology is built into the RAS modeling platform using excess rainfall-on-grid methodology.
 - Hydrologic information will be updated to utilize newer features within software and improve accuracy of modeling, such as refined infiltration.
 - The Republican River and West Creek flows will be calibrated to statistical gage analyses performed

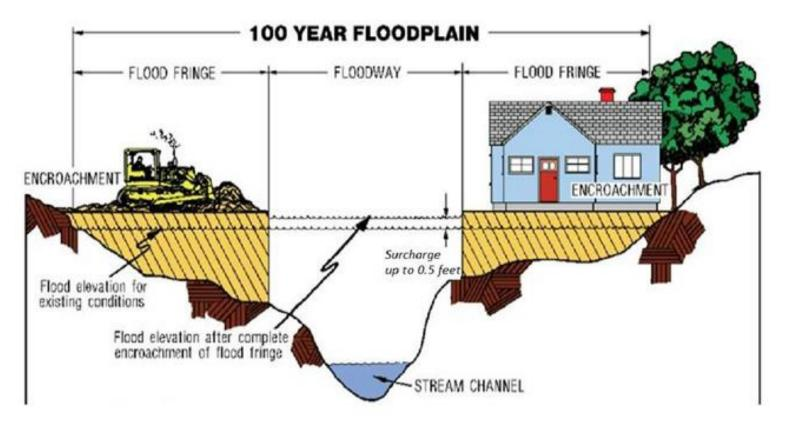


- Modeling for the Enhanced Zone A and Zone AE streams will include field measured structure data and/or as-built survey plans for bridge and culvert crossings.
- Modeling for the Zone AE stream segment will include the development of a 2D floodway.



Floodways

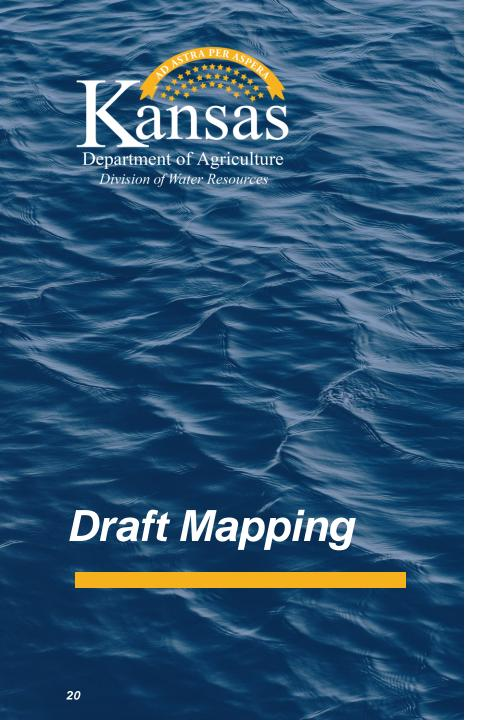
A Floodway is the area within the floodplain that must be reserved in order to discharge the base flood without cumulatively increasing the WSE by more than 1.0 foot.



Levees

There are three non-accredited levee systems in Republic County. These levees will be considered hydraulically insignificant for the 1% annual chance storm.





 Draft floodplains will be developed for all streams with greater than 1 square mile of drainage area or that were mapped on the effective FIRM.





Field Survey Base Map Terrain Collaborative Partnerships **Development** Updated Hydrologic and Hydraulic Modeling Floodplain Mapping **DFIRM** Production Post-Processing Map Adoption

Project Tasks

- Field Survey
- Base Map and Topography Preparation
- Hydrologic and Hydraulic Modeling
- Floodplain Mapping
- DFIRM and FIS Production
- Post-Preliminary

We are ready to move forward with the modeling task

Data



- We will complete the engineering analysis previously described.
- Several rounds of reviews will be completed (internal, independent, KDA).
- We will develop your draft regulatory floodplain maps.
 - *Also known as your Flood Insurance Rate Map (FIRM)
- We will develop your draft Flood Insurance Study (FIS).



We will also be developing flood risk products for the studied areas in Republic County as part of this project.

*Data and tools that can help you plan for ways to reduce your community's flood risk.

Water Surface Elevation Grids



Water Depth Grids



Project Timeline

Kick-off Meeting and Initial Community Feedback: [TODAY!]

Data Development Work:

[Now until early 2025]

- Develop Hydrologic and Hydraulic Models
- Develop Draft Floodplain Maps

Flood Risk Review Meeting:

[~March 2025]

- Obtain your review and feedback on the draft maps
- This is combined with a community review period

Project Timeline, continued

Community comments will be addressed

 Updates will be made to modeling and mapping

Public review of the draft maps

Includes Public Open House

Preliminary Map Products


Preliminary DFIRM
 Community
 Coordination Meeting

Post-Preliminary Processing









Project updates will come by email

- When important milestones are reached
- When action is necessary (reminders)

Future Meetings:

- Flood Risk Review Meeting
 - ~March 2025
- Public Open House



Key Takeaways

Floodplain Mapping Projects take time

Your involvement in this process will result in better flood information for your community

DON'T HESITATE TO CALL, WE ARE HERE TO HELP



Online Project Information

Project Website

- Scoping Maps, Meeting Presentations, Reports and any other relevant information
- https://agriculture.ks.gov/divisions-programs/dwr/floodplain/mapping/mappingprojects/lower-republican-custom-watershed

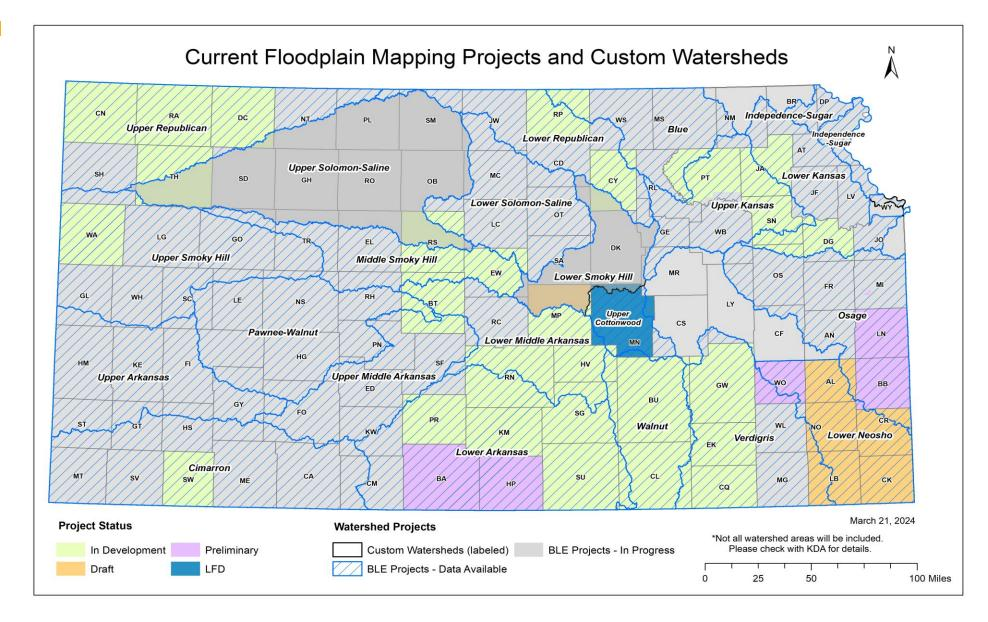
Web Review Map https://gis2.kda.ks.gov/gis/lower_republican/

- Provide comments on areas impacted by past floods, community needs, etc.
- Review of floodplain data

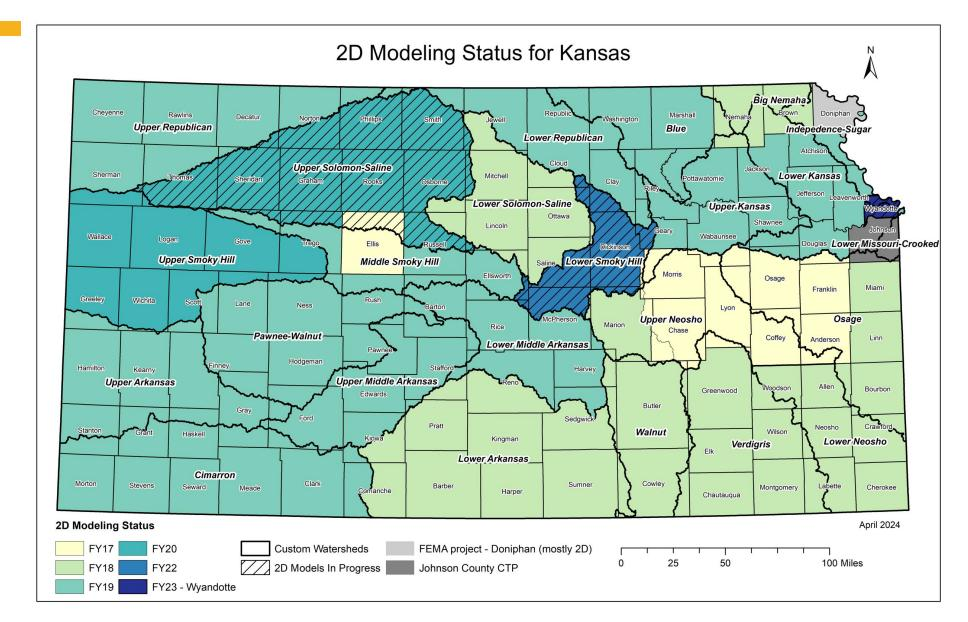
Story Maps

"Floodplain Current": Mapping Process 'Nuts and Bolts'

We are doing similar work across Kansas...



We are doing similar work across Kansas...

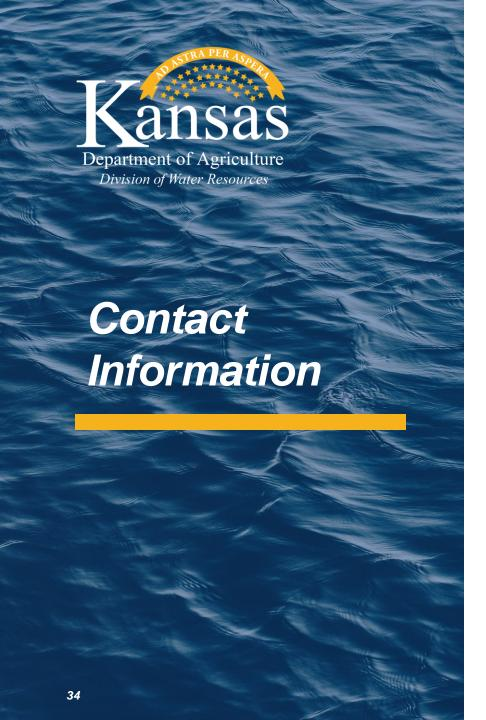




BFE Portal

For Zone A floodplains, you can request BFE data. Keep in mind, BFE data is subject to change.

TZ					
Lansas Department of Agriculture	Kansas	Base	Flood	Elevation	Portal
Home	About	Help			
Portal Registration					
First Name					
Last Name					
User name					
Title					
Phone					
Email Address					
Address					
City					
Zip					
State	Kansas		~		
		Ro	egister		



Tara Lanzrath, CFM

Tara.Lanzrath@ks.gov D: 785-296-2513 State NFIP Coordinator

William Pace, CFM

William.Pace@ks.gov D: 785-296-5440 Floodplain Mapping Specialist

Dawn Livingston

Dawn.Livingston@fema.dhs.gov D: 816-283-7055 Regional Project Officer, FEMA Region 7

Joanna Rohlf, CFM

Joanna.Rohlf@ks.gov

D: 785-296-7769
Floodplain Mapping Coordinator

Cheyenne Sun Eagle, CFM

Cheyenne.suneagle@ks.gov D: 785-296-0854 NFIP Specialist

Keegan Schwartz

Keegan.schwartz@ks.gov D: 785-296-4622 Floodplain Outreach Specialist

Maria Neeland, PE, CFM

mneeland@benesch.com D: 785-320-4827

Project Manager, Benesch

