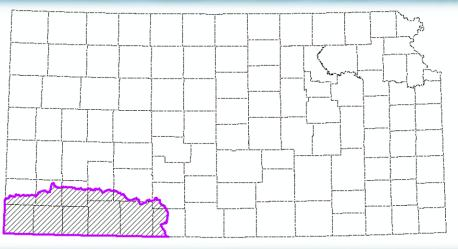
# Cimarron Custom Watershed Discovery Meeting

February 24th, 2023



While we are waiting, please enter your name and community in the chat box!





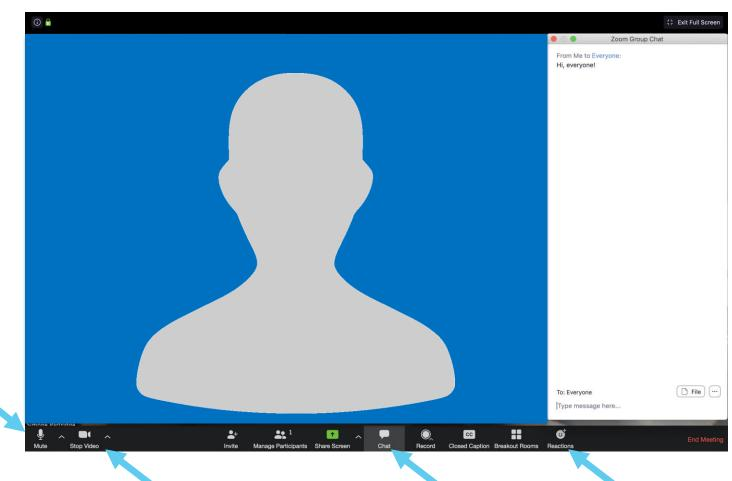


Thank you for joining us today!

Your input is very important to this work.



## **Zoom Features**







Mute /

**Unmute** 

Start your Video

Use the Chat Feature

Reactions

### Rules of the Road

- Attendees may be muted during the presentation, to help eliminate background noise.
- Check out the chat to ask questions during the presentation! Or feel free
  to "raise your hand." We will pause for questions and unmute the lines at
  various stopping points.
- For technical difficulties: send a private chat to Bill Pace or email william.pace@ks.gov.
- We'll be recording this webinar for those who aren't able to attend today.



## **Introductions**

#### **Kansas Department of Agriculture**

Joanna Rohlf, *GISP, CFM*Floodplain Mapping Coordinator

William Pace, *CFM*Floodplain Mapping Specialist

Patrick Bonine
Floodplain Mapping Specialist

Tara Lanzrath, *CFM*State NFIP Coordinator

Cheyenne Sun Eagle, *CFM NFIP Specialist* 



#### **AECOM Technical Services, Inc.**

Katie Ringland, PE, CFM Project Manager

Hayden Edwards Engineer

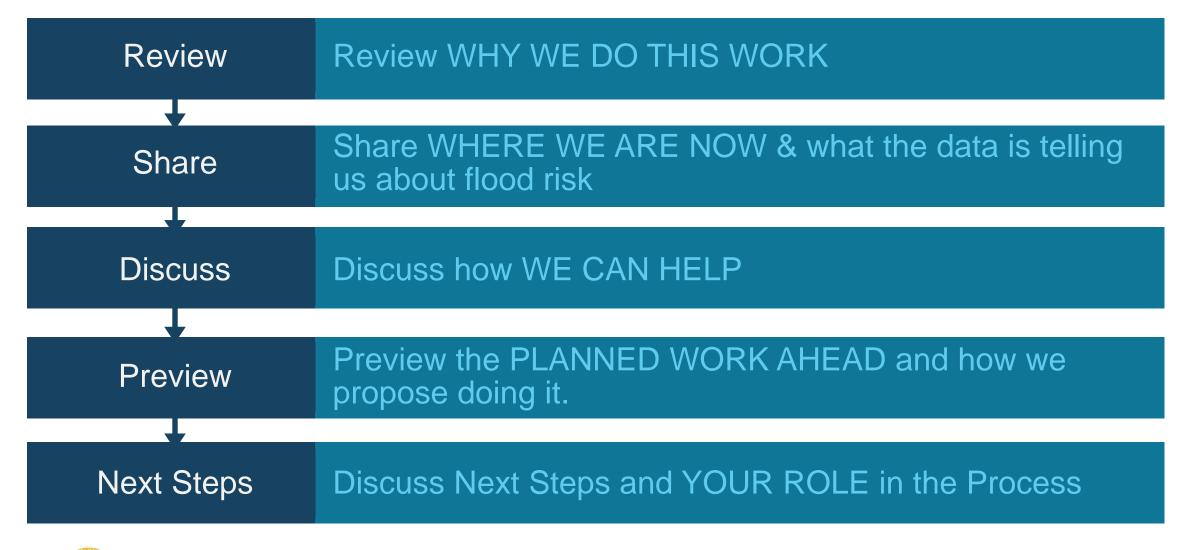
#### **FEMA Region VII**

Dawn Livingston, Regional Project Officer





## **Today's Goals**





## Why We Do This Work



## **FEMA Floodplain Mapping Program**

- Risk Mapping, Assessment, and Planning (Risk MAP).
- Performed on a watershed basis.
- Consists of both Regulatory & Non-Regulatory Products.
- Through Risk MAP, we provide updated floodplain maps, as well as other (free!) data and tools that can help you plan to reduce your community's risk.



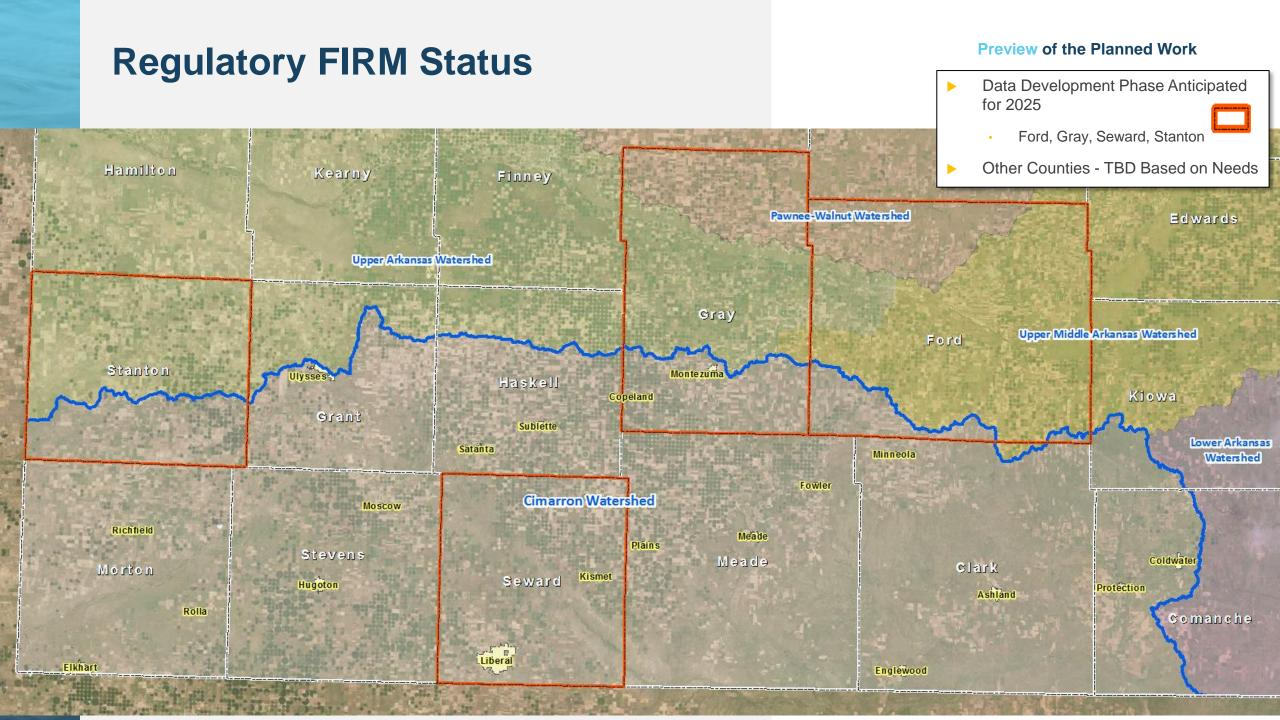
## Planning: The "P" in Risk MAP

- The flood risk data from this work can and should inform your regional Hazard Mitigation Plan (HMP).
  - Region C: Grant, Morton, Stanton, and Stevens Counties
  - Region D: Clark, Ford, Gray, Haskell, Meade, and Seward Counties
  - Region E: Comanche and Kiowa Counties
- Common themes in the regional plans:
  - Some communities are prone to flash flooding during heavy rainfall.
  - Study drainage issues in flood prone areas and make recommendations for flood control measures, flood management procedures, and low-water crossing improvements.
  - Drought and Water Conservation is an important issue

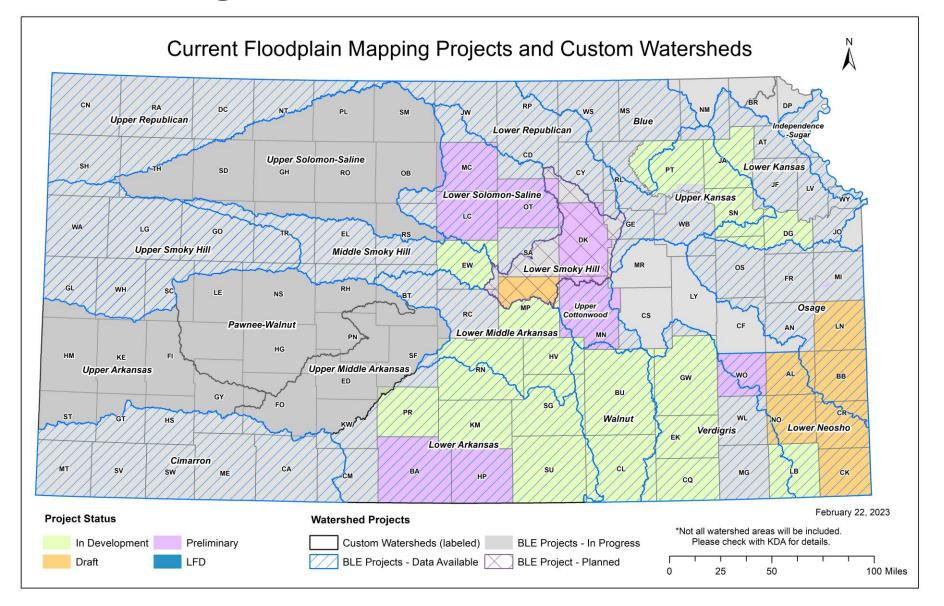








## We are doing this work across Kansas...



## Participation in the National Flood Insurance Program (NFIP)

- Blue = Participates
   Red = Not Participating
- Cities of Ashland, Coldwater, Copeland, Elkhart, Englewood, Fowler, Hugoton, Kismet, Liberal, Meade, Minneola, Montezuma, Moscow, Plains, Protection, Richfield, Rolla, Satanta, Sublette, and Ulysses
- Clark, Comanche, Ford, Grant, Gray, Haskell, Kiowa, Meade, Morton, Seward, Stanton, and Stevens Counties.



## Benefits of joining the NFIP!

- Property owners would be able to insure against flood losses (in or outside of the regulatory SFHA)
- Qualify for federal grants or loans for development
- Qualify for federal disaster assistance for damages caused by a flood
- Adoption of a floodplain management ordinance leads to smart development against flood risk

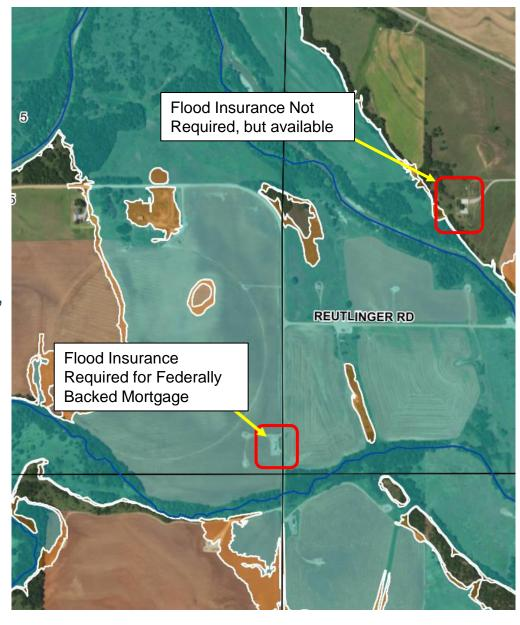






## Participation in the NFIP

- NFIP Participation is voluntary. To participate a community must:
  - Adopt a Floodplain Management Ordinance and regulate development in the floodplain
    - The community designates a floodplain administrator,
       which often have other roles in the community (i.e.
       city clerk, engineer, planner).
    - The flood zone determines the locations that need to regulated.
  - Adopt a Resolution for Participating in the NFIP
  - Complete the Application for Participation







## **NFIP** Participation Requirements

- Adopt and enforce all applicable NFIP regulations
- Require permits for ALL development in the Special Flood Hazard Area (SFHA)
- Obtain proof of compliance with local floodplain management ordinance for all permits
- Maintain Floodplain Management Records
- Helping residents obtain information on flood hazards, floodplain map data, flood insurance and proper construction measures



## **Number of Flood Insurance Policies**

- Comanche County 0
  - Protection 1
- Ford County 31
  - Dodge City\* 9
- Gray County 0
  - Cimarron\* 1

- Haskell County 0
  - Satanta 1
- Kiowa County 0
  - Greensburg\* 1
- Seward County 1
  - Liberal 22

- Counties without Flood
   Insurance Policies in Force
  - Clark
  - Grant
  - Meade
  - Morton
  - Stanton
  - Stevens



Where We Are Now & What the Early Flood Risk Data is Telling Us



## Base Level Engineering (BLE) is Complete

- BLE is an engineering approach that provides an initial high-level (or "base line") understanding of flood hazards, with enough information for us to draft initial floodplain designations.
- We're starting to develop and share this initial data because we've learned that the earlier we start partnering with you, the more accurate the map.
- The BLE data is **not regulatory** but could lead to regulatory maps if that path is pursued.

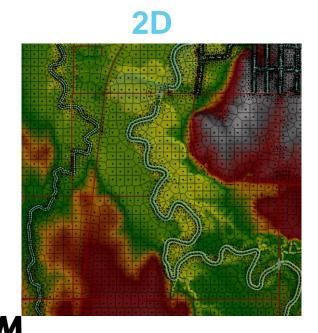
**FLOODPLAIN:** On the maps we create, the floodplains, also known as Special Flood Hazard Areas (SFHAs), are areas with high flood risk – where a flood of a certain level has a 1-percent chance of happening each year.

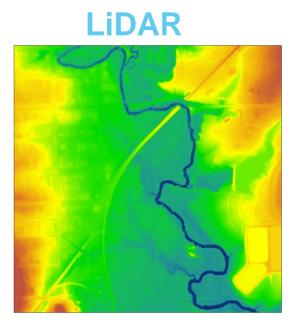




## We Use 2D Hydraulic Modeling and LIDAR in our BLE

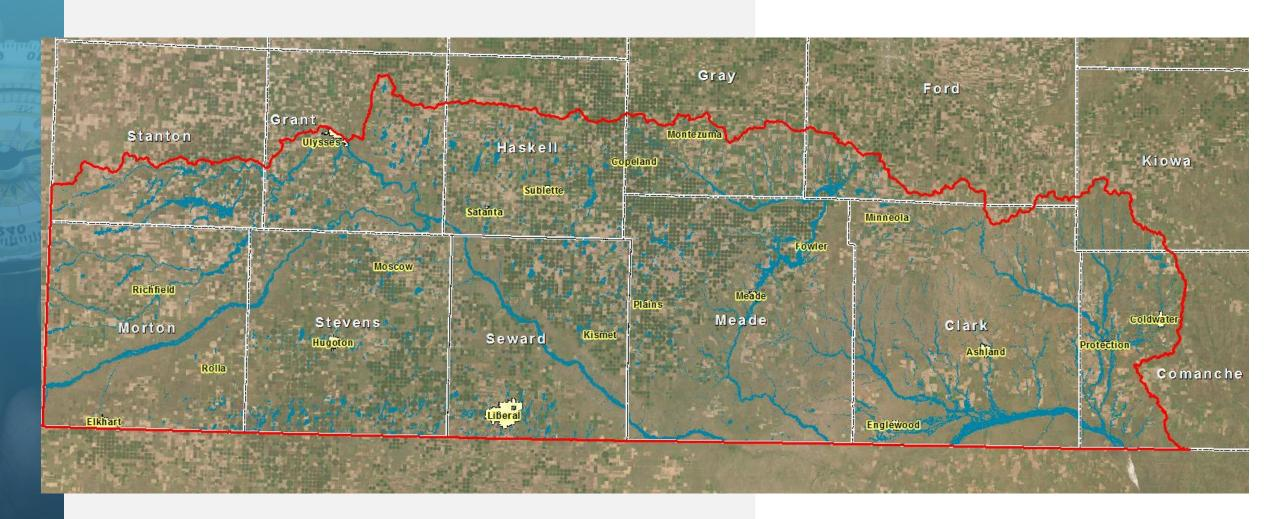
- Most effective maps in Kansas were modeled in one dimension (1D) and are based on 10-meter Digital Elevation Model
- Two-dimensional (2D) modeling and LiDAR- enhanced maps provide greater resolution and the ability to analyze how water moves across land using elevations and depth grids





## **BLE Study Area**

## BLE floodplains are complete for this study area



## **Limitations of BLE Modeling**

- Hydraulic structures, such as culvert and bridge openings, are not included
- Storm sewer networks in communities are not included
- Certified Levees are not accurately modeled because closure structures are not included into the model to prevent backwater



## Where We Are Now: DISCOVERY

This is one of the most important phases of our work, where we:

- Review the flood risk information together and get your feedback;
- Identify interest in moving forward with regulatory mapping and what data we might need to accurately update your flood risk; and
- Determine, with you, where mitigation (taking steps to reduce risk) makes sense for your community.



## **Discovery Reports and Maps**



#### Discovery Report

Cimarron Custom Watershed

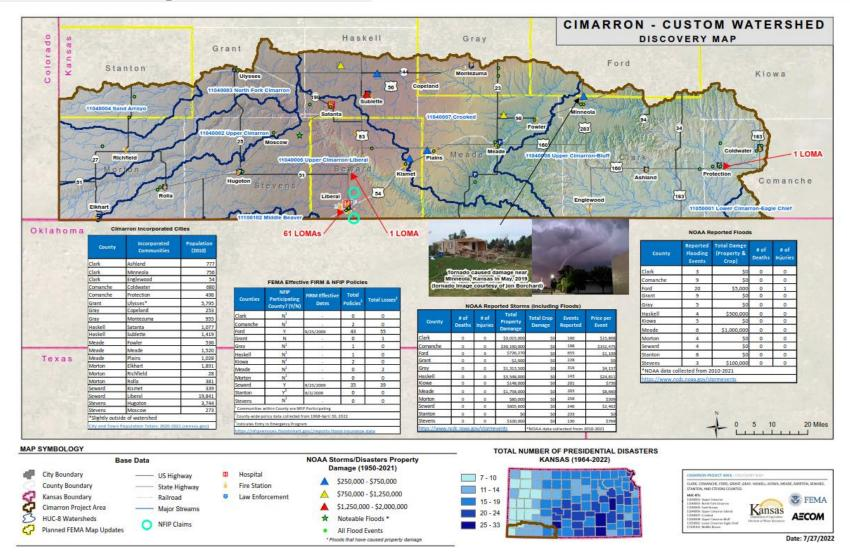
HUCs 11040002, 11040003, 11040004, 11040006, 11040007, 11040008, 11050001, and 11100102

July 2022

MIP Case Number: 20-07-0011S





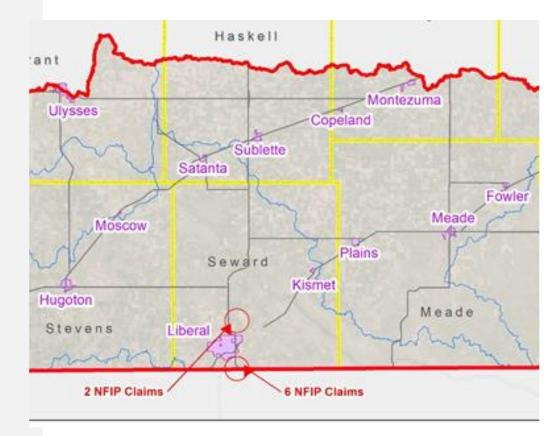


## Repetitive Loss Structures

Insurable buildings for which the NFIP paid 2 or more claims of more than \$1,000 in a 10-year period.

2 Repetitive Loss Clusters near Liberal

NOTE: if you have an area where structures have been repeatedly damaged, we want to know! It's worth taking a closer look, and we might be able to help.




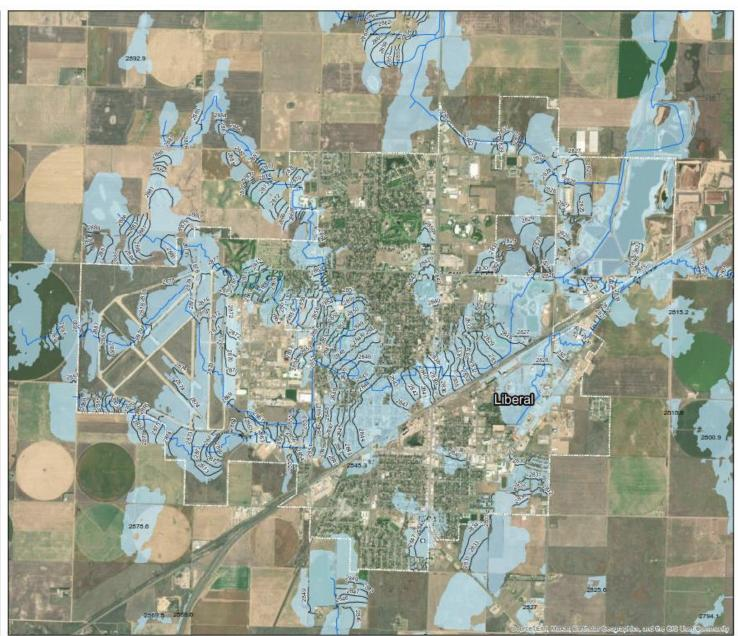
## **Draft Floodplains**

#### NATIONAL FLOOD **INSURANCE PROGRAM** DISCOVERY 2D BLE WORKMAP Liberal, Kansas **Seward County**



#### MAP SYMBOLOGY





## **Draft Floodplains**


## NATIONAL FLOOD INSURANCE PROGRAM

DISCOVERY 2D BLE WORKMAP

Kismet, Kansas Seward County



#### MAP SYMBOLOGY






### **Changes Since Last Flood Insurance Rate Map (FIRM)**

BLE Floodplain compared to Current Effective Floodplain
\*Only applies to Seward County, Ford County, Meade, Protection, Fowler, Englewood, and Elkhart







## How We Can Help

"Mitigation Technical Assistance"



## Some Ways We Can Help

- Provide ideas on how to reduce flooding in trouble spots.
- Provide risk assessments for structures in your community, to help property owners understand the need for flood insurance, or to help you protect important public buildings.
- Use engineering analysis to show you what types of projects could reduce the impacts in floodprone areas.
- Assist with the Benefit-Cost Analysis if you are putting together a grant application.
- Support your participation in the Community Rating System.
- Help you explain flood risk and what it means to your community members.







#### KANSAS DEPARTMENT OF AGRICULTURE

Serving the State's Largest Industry

Text Size: aA | aA | Reset

Contact Us

FA0s

Kansas Floodplain Map Viewer LOMC Search Mapping Projects Technical Assistance

**Divisions & Programs** Services Divisions & Programs > Division of Water Resources >

**Public Information** 

Floodplain Management > Mapping > Technical Assistance

#### Technical Assistance

#### TECHNICAL ASSISTANCE PROJECTS

- Hoisington
- South Hutchinson
- Solomon
- Topeka
- Gypsum
- Osawatomie
- Sun City
- Winfield
- Dodge City
- Upper Republican
- Garden Plain

#### **TECHNICAL ASSISTANCE INFORMATION**

FEMA Funds for technical assistance projects have come available in recent Cooperating Technical Partner (CTP) funding cycles. These projects do not include funding for construction of projects, but they can be utilized for modeling mitigation scenarios for possible projects. These funds can be applied for grant-related purposes, ordinance or code support, engineering and analysis, planning, outreach and education. Communities within Kansas can apply for Technical Assistance support through KDA, though priority will be given where there are active mapping projects. For questions, please contact Tara Lanzrath, by phone at 785-296-2513 or email.

Technical Assistance Request Fillable Form





You can visit the KDA website for more information, including a link to a fillable request form:

https://www.agricultur e.ks.gov/divisionsprograms/dwr/floodpla in/mapping/technicalassistance

## City of Concordia Technical Assistance Project 21st Dam and City Storm Sewer Model

Using XPSWM to model the City of Concordia sub-surface storm sewer system and 21st Street and Plum Road Dams resulted in lower water surface elevations compared to the 2D BLE study and the Effective

FIRM.

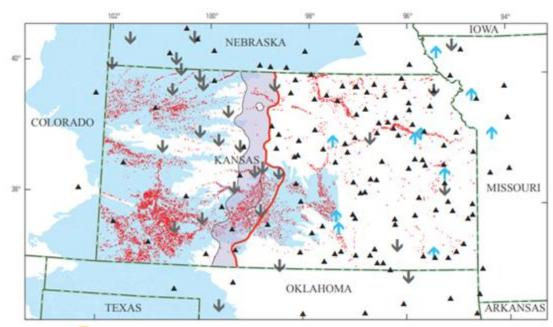
4th St					THE VALUE OF	
WSthSt	te Hwy 28	THE STATE OF THE S	Wilde A Es	th.St	y St	s St
		itate Hwy 9	5		Valley St	Drake St St Francis St
Priest green and wether			Kansas St			
Stopp South Stopp	50	no inco		Singapo (SA)		Doster St
2.7.5	olg H 8		E 8th St			Marriew St St St Dost
Company of the State of the Sta	Washington	op () () com	E9th.St	pipago in a la l	4	Liss St Julie St
Weth State of the Weth State o				18 PM	Vallet St	
W10thSt	non-com	Cou	net a g	do Pero B		Oth St
Winds	Salua Dene		it St	potent of		E11th St
W12InSt 5	7 D D C		Decor E 12th St	15	1006	Kemp St
Wenter				uce Str	0 po	- <u>8</u>
if up to one if W13	thSt		Lungs = 0000			Terra Cit
w14thSt		8 A	E14th	St	Les s	
W.15thSt	i i	US Hwy		E 115th St		
			SCOR BYELL	E1ath St	CONTRACTOR OF STREET	₩
wietist				q ho a	100	7
(2) <b>E</b> W1	th St			E17th	St	
Tower Column W 18th St	Cook of remote	E 18th St			11	
Tower Feck &	W19thSt	E 19th St	A NOW			1
			A T	100		
S SOLOW	W20th St 21st St	E20th St	THE TOTAL PROPERTY OF THE PARTY	77.4		Quarry Rd
	Asia Control		111 1/	1	1/2	PH 68
		-1.2			1/6	
Cards Of	Siles of			22 >	1	SOTINE
The Part of the Pa	80 Q.	Stinko	/20	22 >	(PS	WMM
16	A STATE OF THE STA	4			WITH STATE	Q

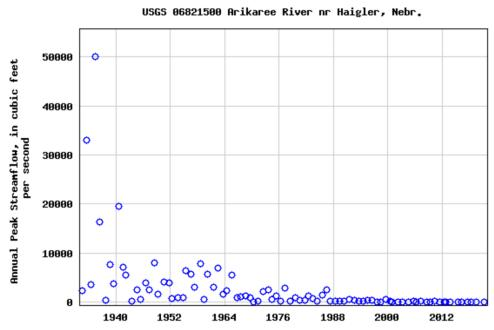
Model Scenario	Structures in SFHA		
2D BLE Zone A	248		
XPSWMM	35		
1D/2D			
(Depths Greater than			
0.5 ft)			



## Technical Assistance Project: Western Kansas Hydrology Pilot Study

- Groundwater Irrigation has caused streamflow to decline since 1978
- Challenges encountered due to discrepancies in Model Calibration Data
- Technical Assistance Study performed to analyze hydrology scenarios
  - Mixed Population Gage Analysis
  - Methodology updated to represent streamflow loss

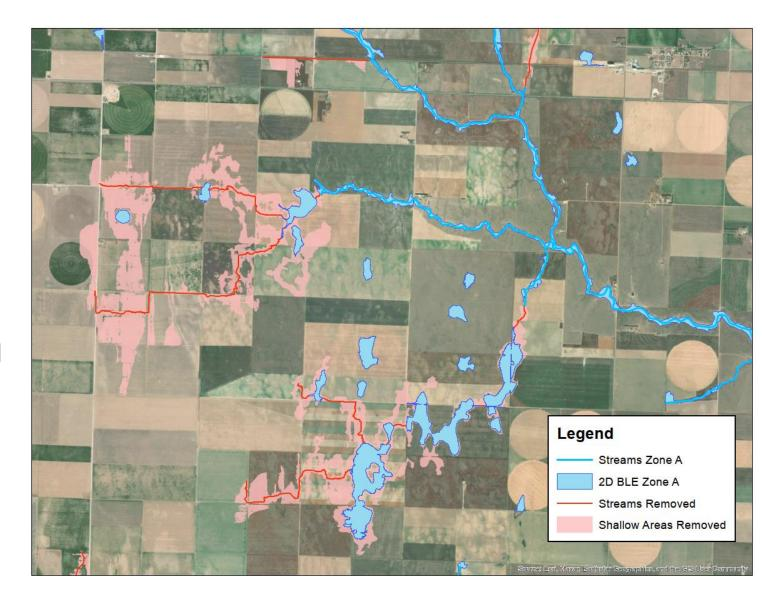






## Western Kansas Mapping Challenges

- Due to flat terrain and playa basins, streams were picking up shallow rainfall flooding using standard mapping procedures
- Streamlines were trimmed to represent defined channels
- Shallow flooding areas less than 1 foot of depth removed, except in cities
- Playa flooding greater than 1 foot of depth and 5 acres in surface area retained as BLE Zone A







# Preview of the Planned Work

Which We Call Our Data Development Scope



## BLE Data is Best Available data in this Watershed

- Current Effective Zone A maps exist in Seward County, Ford County, Meade, Protection, Fowler, Englewood, and Elkhart
- This BLE Data can be used to determine Base Flood Elevations (BFE's) that supersede previous Zone A floodplains
- You can request BFE data from the BFE Portal. Keep in mind, BLE data is subject to change if a regulatory project is decided to move forward.

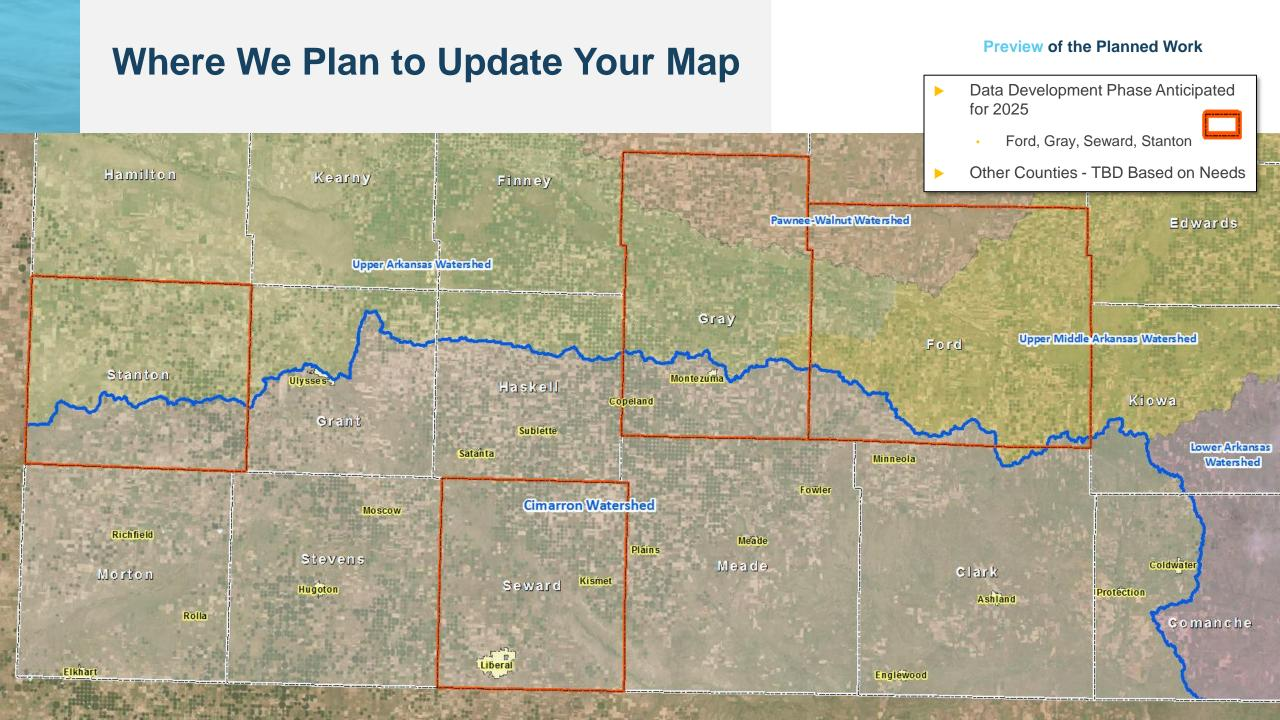
**Portal Registration** First Name **Last Name** User name Title Phone **Email Address** Address City State

Kansas Base Flood Elevation Portal

https://maps.kgs.ku.edu/fpm\_bfe/login.cfm







#### **Data Development Scope**

Proposed scope if a county projects moves forward with data development and regulatory maps

For most of the countywide footprint...

#### Zone A

- Developed from 2D BLE Models and Mapping updated with Feedback from Discovery
- No Base Flood Elevations (BFEs) on the regulatory map, but available
- Water Surface Elevation and Depth
   Grids generated
- 2D Zone A BLE is easily scalable to enhanced Zone AE.

For specific areas identified as needing more detail...

#### **Zone AE**

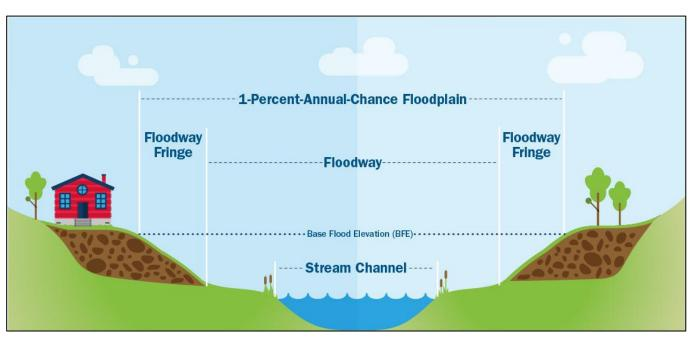
- Culvert and bridge openings are included in the modeling
- Added detail to breaklines and land cover data in the modeling
- Additional Hydrology Calibration
- May have a floodway
- Base Flood Elevations (BFEs) will be shown on the regulatory map
- Water Surface Elevation and Depth
   Grids will be generated

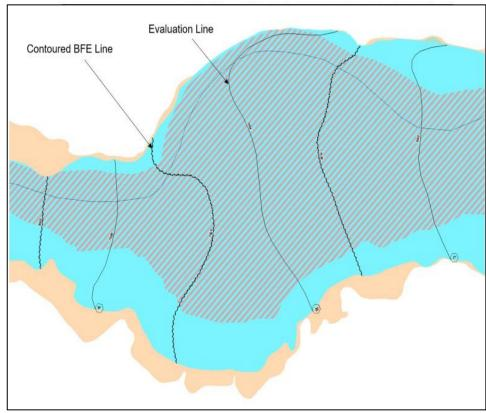




#### What is a Floodway?

- Zone AE: with or without a floodway
  - If there is a floodway on the current map, the new map must have a floodway
  - If there is not a current floodway, a floodway is optional









## Next Steps and Your Role in the Process



#### **Project Timeline**

#### **Discovery Meeting:** Today!

- What data could contribute to making the map as accurate as possible?
- Revisit what flood risk reduction steps you are considering and how we can help!
- Provide feedback on data development scope, and mapping needs

#### Data Development Work:

- Seward County (~2025)
- Stanton County (~2025)
- Gray County (~2025)
- Ford County (~2025)
- Additional Interested Counties

Your review and feedback on the draft maps





#### **Project Timeline, continued**

Once feedback is received, there is a public review of the draft maps

 We'll need your help in getting the word out to your residents Preliminary Map Products

Post-Preliminary Processing









#### STEP ONE: Provide Feedback on the BLE Maps

We want to incorporate your feedback into our work ahead.

#### This could include:

- Review BLE floodplains and comment
- Review stream extents and comment
- Provide information on community needs or areas of specific concern.
  - Intersections that often flood and stop traffic
  - Drainage problems
  - Parts of town where homes or businesses have flooded

#### How?

- Provide comments directly on the map (we'll show you how in a minute)
- Email this team
- Call one of us!





<sup>\*</sup> Updates to the BLE Maps will only be made if a county project is taken through data development and regulatory mapping.

#### **STEP TWO: Provide Insight and Data**

Provide information that would be useful for our mapping team to be aware of.

- Are there areas of recent construction/development?
- Are there plans for new construction/development?
- Are there tricky areas that may require a closer look?
- Do you have projects underway, related to flooding, that we could help with?
- Do you have information you have about past flooding, such as high water marks?
- Do you have updated Aerial Imagery (We typically use the latest imagery from NAIP)?
- Do you have survey or as-built plan information (culverts, bridge openings, channel geometry)?
- Are there any revision approved for your previous map (Letters of Map Revision or Amendments)?



#### **STEP THREE: Review Modeling Approach**

Provide input on our proposed approach for the Data Development that will inform your regulatory map (also known as your Flood Insurance Rate Map, or FIRM)

 Comment period goes until 3/24/2023 (More time can be provided if needed)





#### **Key Takeaways**

- 2D BLE and Discovery projects are nearing the completion of the timeline
- If the regulatory project is selected to move forward, the full process is going to take time.
- Your involvement will help us produce better maps!
  - Get the word out and encourage participation in this project.
  - Review information as it becomes available.

DON'T HESITATE TO CALL; WE ARE AVAILABLE.





#### **Stay Informed**

- Email List
  - Get us names, addresses, and titles
  - Will be main source of project updates
- Project Updates
  - When important milestones are reached
  - When action is necessary (reminders)
- Meetings
  - Five planned meetings
    - For BLE/Discovery: Kickoff (DONE), Discovery Meeting (Today!)
    - For Regulatory Updates: Flood Risk Review, Open House, Post-Preliminary CCO meeting
  - Others, as needed





## Resources and Contact Information

#### **Online Project Information**

- Project Website
  - Scoping Maps, Project Timeline, Meeting Presentations, Newsletters, Technical Reports, Web Review Map
  - https://agriculture.ks.gov/divisionsprograms/dwr/floodplain/mapping/mapping-projects/
- Web Review Map
  - Review of BLE data
  - https://gis2.kda.ks.gov/gis/cimarron/
    - This link will not be public facing until the project has been through Data Development
- Story Maps
  - "Floodplain Current:" Mapping Process 'Nuts and Bolts'
- BFE Portal (Zone A or Unmapped Areas)
  - https://maps.kgs.ku.edu/fpm\_bfe/login.cfm





#### **KDA Contact Information**

Joanna Rohlf, GISP, CFM Joanna.Rohlf@ks.gov

D: 785-296-7769

Floodplain Mapping Coordinator

William Pace, CFM

William.Pace@ks.gov

D: 785-296-5440

Floodplain Mapping Specialist

Patrick Bonine

Patrick.Bonine@ks.gov

D: 785-296-4422

Floodplain Mapping Specialist

Tara Lanzrath @ka gay

Tara.Lanzrath@ks.gov

D: 785-296-2513 M: 785-276-9359

**State NFIP Coordinator** 

Cheyenne Sun Eagle, CFM

Cheyenne.SunEagle@ks.gov

D: 785-296-0854

NFIP Specialist





#### **AECOM Contact Information**

Katie Ringland PE, CFM

Katie.Ringland@aecom.com

O: 816-561-4443

**Project Manager** 

Hayden Edwards

hayden.edwards@aecom.com

O: 816-561-4443

Engineer

#### **FEMA Contact Information**

Dawn Livingston

Dawn.Livingston@fema.dhs.gov

O: 816-283-7055 M: 816-810-1609

Regional Project Officer





# **Any Questions?**



## Interactive Map Review and Discussion

Web Map Link:

https://gis2.kda.ks.gov/gis/cimarron/

#### **Community Identified Flooding**

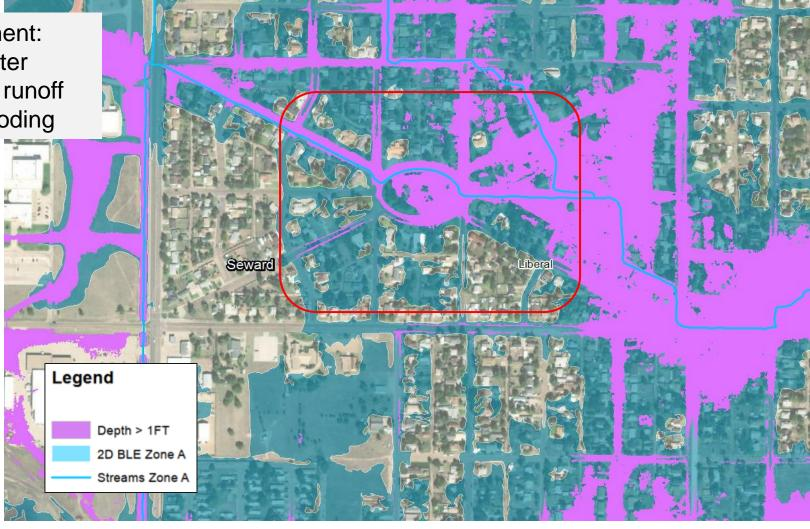
- Community identified flooding was identified during the Discovery process
- Stated Areas of Past Flooding:
  - Seward County
    - Street Flooding in 2017 near Harrison Circle in Liberal
    - Playa 2 flooding in 2017
  - Comanche County
    - Some Flooding of roads around Lake Coldwater
    - Drainage issues in Protection near Broadway and Maple St.
  - Meade County
    - Portions of southwest Meade City can experience flash flooding
  - Clark County
    - Occasional flooding in Ashland City Park when it rains
    - Surface water flooding in Minneola near intersections of US HWY 54/Poplar and HWY 283/Locust





#### Seward County – City of Liberal

Kick-off Meeting Comment: Drainage issue with water flowing to the east with runoff from the west. 2017 flooding



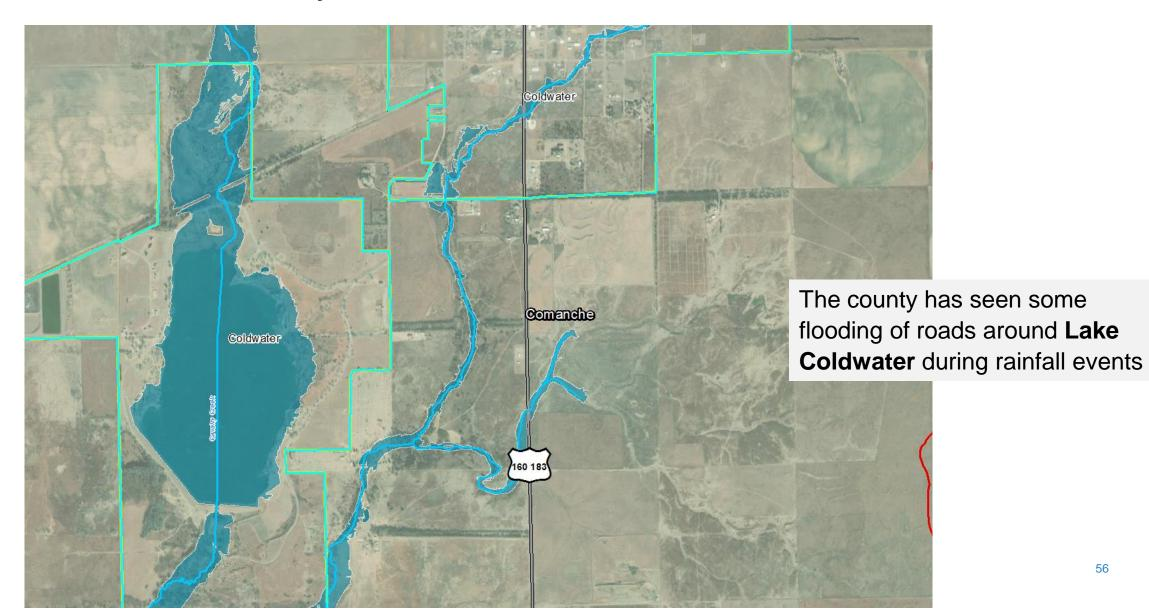




#### Seward County – City of Liberal

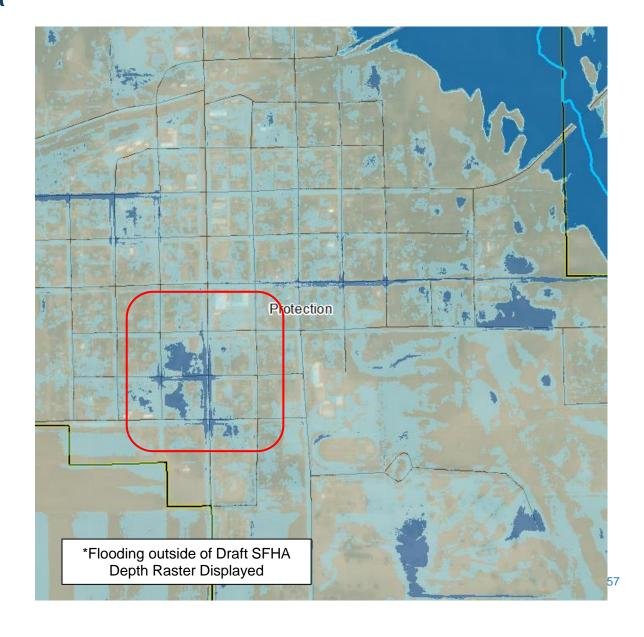


#### Comanche County – Lake Coldwater



#### Comanche County - Winona

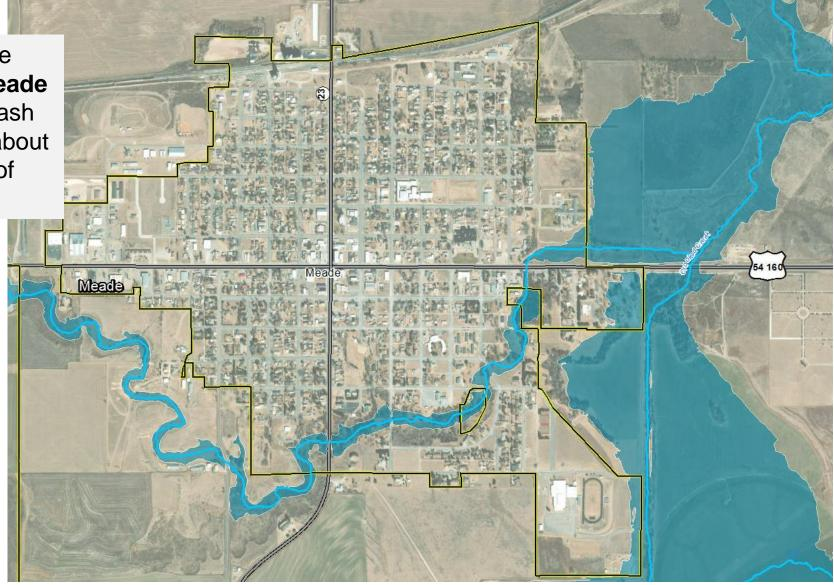
 There are low lying areas that could be protected more with better roads and road-drainage. One such area is around the intersection of Broadway and Maple Street. The city is looking into repaving Broadway to help with this flooding





#### Meade County – City of Meade

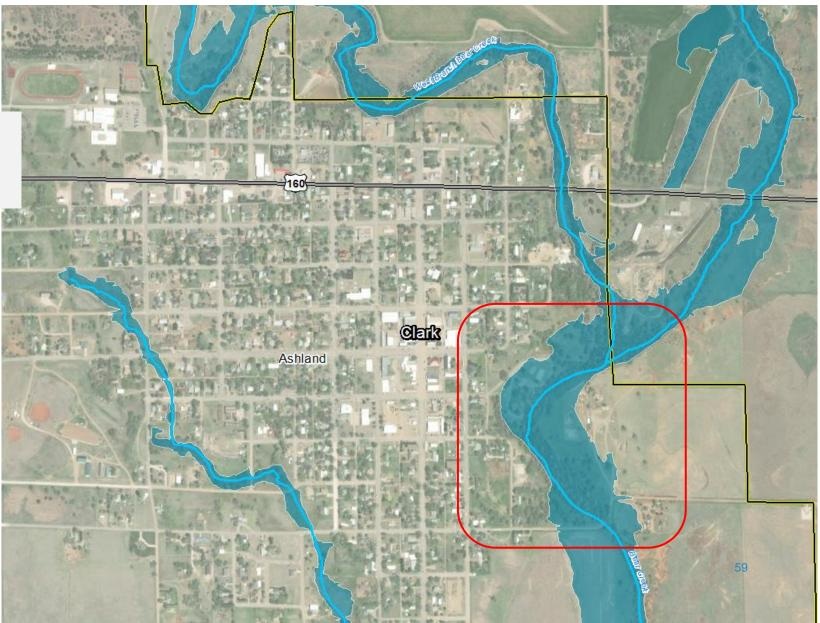
When it does rain, there are portions of southwest Meade City that can experience flash flooding. Residents know about this however and stay out of the way.





#### Clark County – Ashland

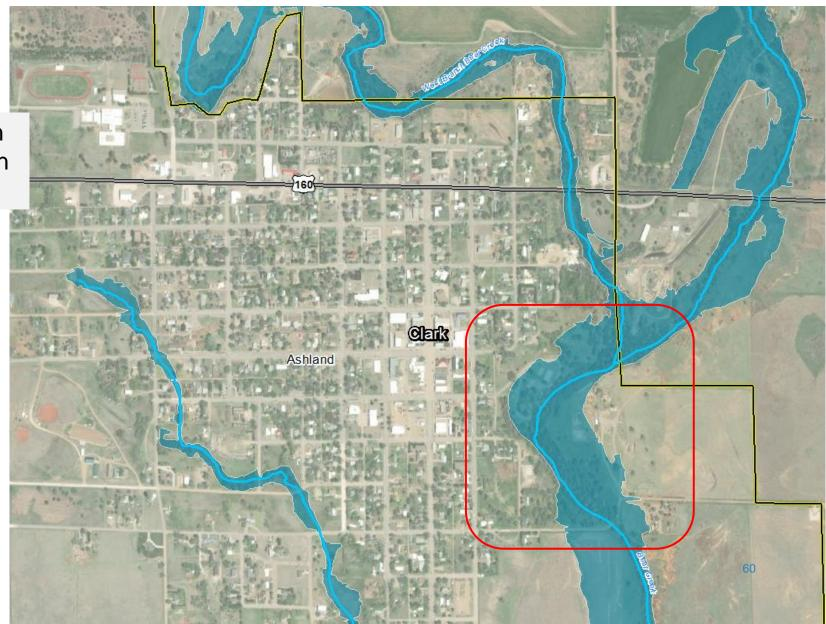
There is occasional flooding in the **Ashland City's Park** when it rains.





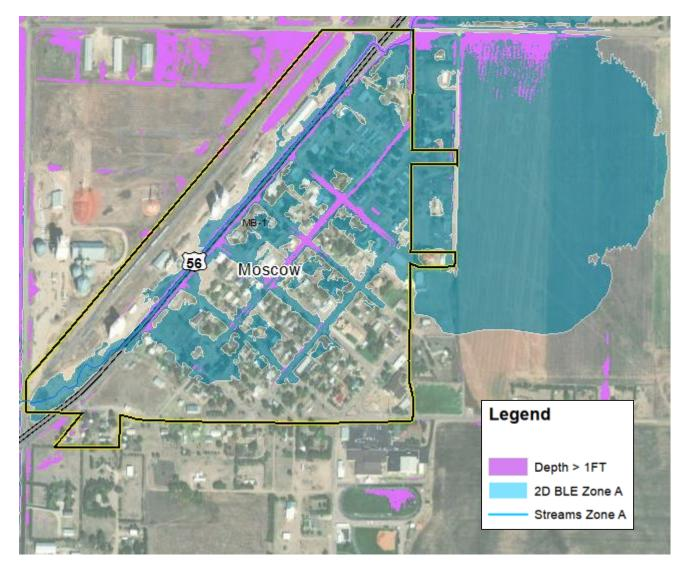
#### Clark County – Ashland

There is occasional flooding in the **Ashland City's Park** when it rains.





#### Stevens County – Moscow







#### Stevens County – Hugoton

